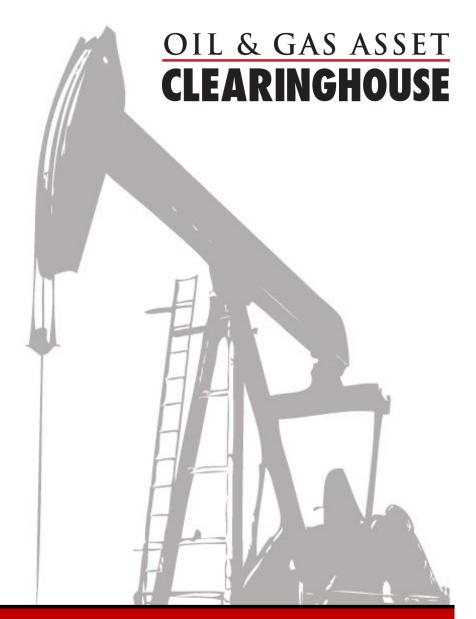


First Rock, Inc.

HBP Leasehold Acquisition Package Frio County, Texas



Executive Summary

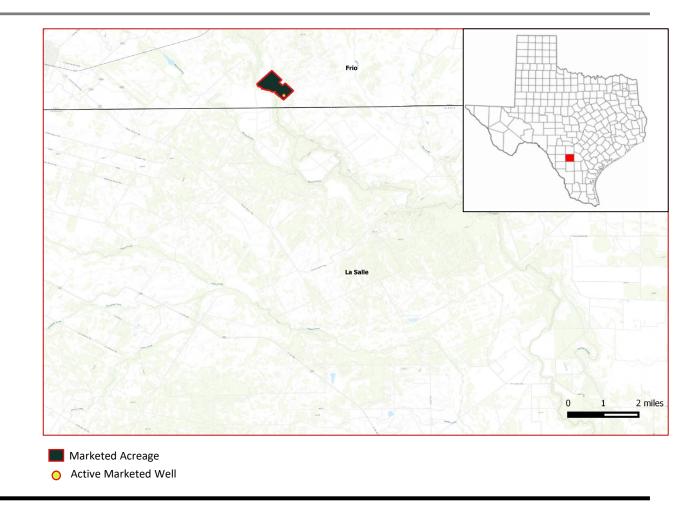
The Oil and Gas Asset Clearinghouse, LLC is partnering with First Rock to market a package that includes 280 acres HBP, along with 100% Working Interest 74.24% NRI in one (1) PDP well located in Frio County, Texas.

Summary

- 1 Austin Chalk PDP well on Frio/La Salle county line
- 280 acres HBP, surface to 7,950'
- 48 Eagle Ford permits filed this year to date in 10mile radius
- Direct offset operators include Blackbrush, Nextera, Goodrich Petroleum, CNOOC
- Offset production is primarily oil averaging >90% on IP24 tests
- Operator will consider an acreage only sell

Asset Highlights

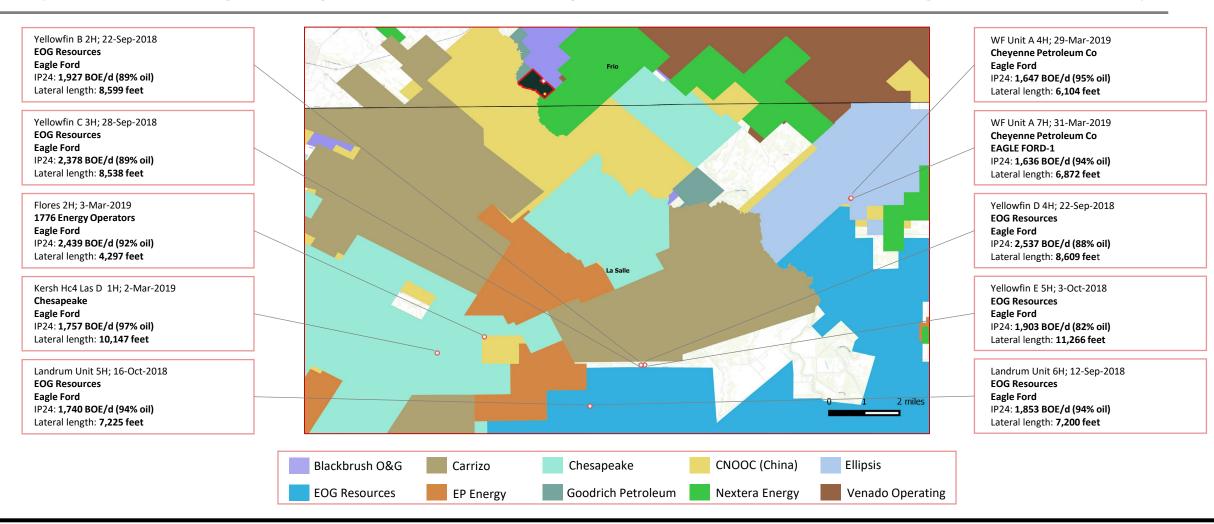
Producing wells	1
Working Interest	100 / 74.24 % (WI/NRI)
Current Net Production	54 Boepm
Total Acreage	280 HBP



First Rock Inc

Operator Presence in the Vicinity

EOG operates 8 wells with average IP24 rates greater than 1,300 BOE/d - including the Yellowfin D 4H well which achieved an average IP rate of 2,537 BOE/d in Sep-2018^[1]

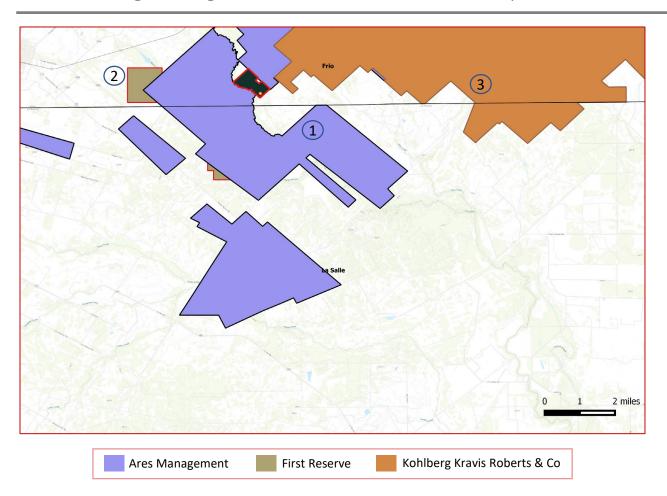




First Rock Inc

Private Equity Presence in the Vicinity

Marketed Acreage is contiguous with Blackbeard Oil & Gas' current position in Frio and La Salle counties



Blackbrush Oil & Gas

Ares Management acquired the company from EIG Global, Tailwater Capital and Mantucket Capital for \$400 million in Jun-2014. EIG, Tailwater and Mantucket had previously committed \$470 million during 2011 to 2013

Commitment (\$): \$400 million

Brief: ~360,000 gross acres in South Texas



Texas American Resources Company

Funded by First Reserve Corp in Sep-2018

Commitment (\$): Unknown

Brief: Holds operated assets in LaSalle Co., and Frio Co., TX.



Venado Operating

Backed by Kohlberg Kravis Roberts & Co in Sep-2016

Commitment (\$): Unknown

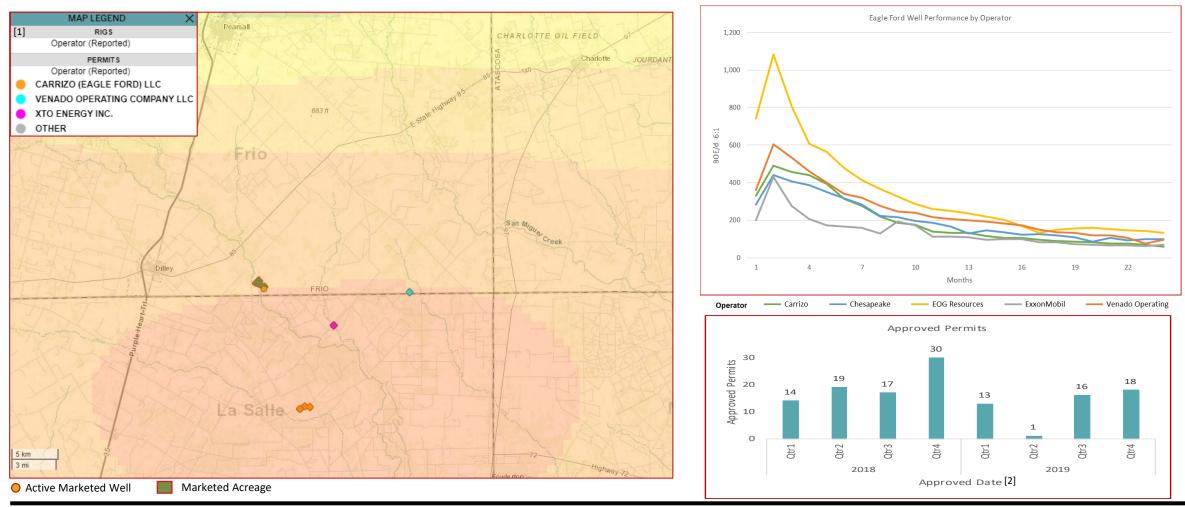
Brief: ~135,000+ net Eagle Ford acres



First Rock Inc

Developmental Activity in the Vicinity

Carrizo filed for 13 drilling permits for horizontal wells within 10-miles of the marketed assets during the last 3 months





Footnotes: [1] Drilling Permit heatmap and Permits approved within a 10-mile radius of the marketed assets during the last 3 months [2] Permits approved within a 10-mile radius of the marketed assets

Source: Enverus

			No	oveml	oer										
Sale Process	Su	М	Т	W	Th	F	Sa	Su	М	Т	W	Th	F	Sa	_
• Electronic Data Room Available November 13, 2019						1	2	1	2	3	4	5	6	7	EDR Ope
• Bids Due December 5, 2019	3	4	5	6	7	8	9	8	9	10	11	12	13	14	Bids Due
Bid instructions available in EDR	10	11	12	13	14	15	16	15	16	17	18	19	20	21	
	17	18	19	20	21	22	23	22	23	24	25	26	27	28	
	24	25	26	27	28	29	30	29	30	31					

For additional questions or information, please contact our team:

Thomas Edwards

Business Development Executive tedwards@ogclearinghouse.com (626) 437-2869

Matt DaPra

Manager-Business Development mdapra@ogclearinghouse.com (713) 277-7923

Matt Stowers

Transaction Manager matt@ogclearinghouse.com (832) 601-7657

Oil & Gas Asset Clearinghouse

Phone: (281) 873-4600 Email: sales@ogclearinghouse.com

The First Rock, Inc. ("Company") is selling certain leasehold assets in Frio County, Texas. Oil & Gas Asset Clearinghouse, LLC ("Clearinghouse") is the exclusive technical, marketing, and transaction advisor for this sale. The Company and Clearinghouse make no representations or warranties, either express or implied, as to the accuracy or completeness of this information or its suitability for any purpose. The sales process contemplated herein is not exclusive. The Company and Clearinghouse reserve the right to withdraw all or any portion of the assets or change all or any terms of this sales process at any time without notice to any potential purchaser.

